



# A snapshot of active transportation for Manitoba's children and youth

Date: October 23, 2013 Presented by: Jackie Avent, ASRTS Program Coordinator

















# What is



- Non-profit hub for practical solutions to greener, better living
- Educate Manitobans about ecological sustainability
- Supported through donations, grants, sponsorship and government.



#### **Active & Safe Routes to School**

- National program, in Manitoba since 2002
- Events
- Research
- School Travel Planning
- Resources
- Mapping
- Data Collection



Bicycle Safety Education



# Things are not how they used to be...

National Baseline 2010 Results.	Parents (Yesterday's Children)	Children (Tomorrow's Parents)
WALKED	58%	28%
BIKED	2%	2%
BUSSED	27%	20%
DRIVEN	13%	41%

"The lost generation of cyclists and pedestrians"

# Winnipeg




Ecole St. Avila, Pembina Trails School Division

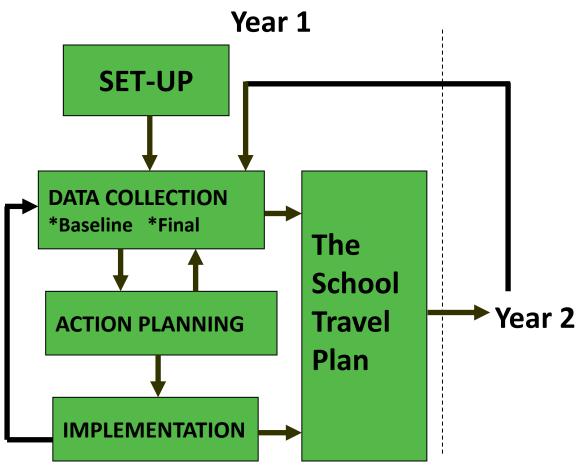
# **Thompson**



Ecole Riverside, School District of Mystery Lake

### **What is School Travel Planning?**






#### **Data Collection**

- Classroom Survey
- Family Survey
- Neighbourhood Walkabout
- Traffic Observations



#### Counterpoint



### **Hanover School Division**



#### **International Walk to School Month**



# **Clean Air Day Walk to School**



### Province of Manitoba's Active Transportation Planning

- Web portal
- Strategic Investments in Active Transportation
- Improved Active Transportation Policy
- Expanded Access to Resources





# City of Winnipeg Pedestrian and Cycling Strategy Development



# Child and Youth Friendly Land Use and Transport Planning Guidelines



# **SKIP – Safe Kids Infrastructure Program**







"I like walking 'cause I get to walk with my friends... and collect things like rocks and stuff on the way to school"

— Grade 3 Student, Woodlawn School



